United Nations Statistics Division



Use of Geospatial Information in Support of Census Operations

Meryem Demirci United Nations Statistics Division

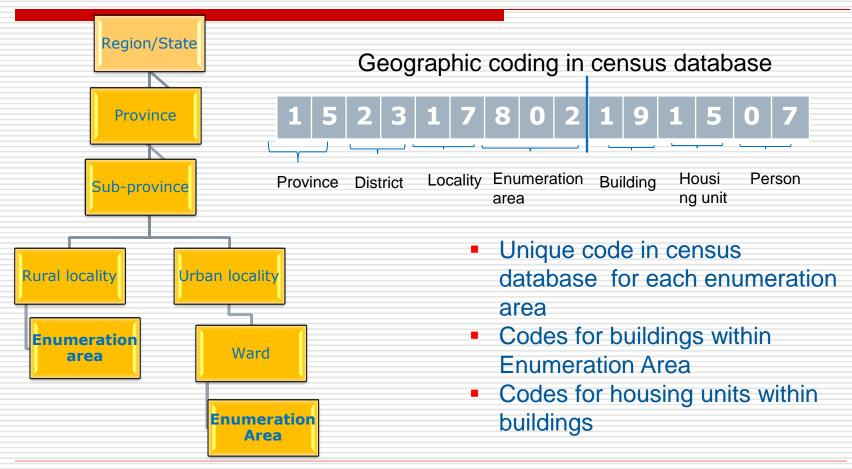


Generic Statistical Business Process

- Planning Questio Mapping Enumer Data nnaire Mapping Enumer ation Processi ng Dissemi Evaluati ng ng nation Evaluati
 - Mapping has been an integral part of census taking for a long time
 - The quality of maps used in the census has a major influence on the quality and reliability of census data
 - ensuring full coverage of geographic areas/buildings/housing units/people
 - About 60 % of countries used GIS for establishing census maps in the 2010 round



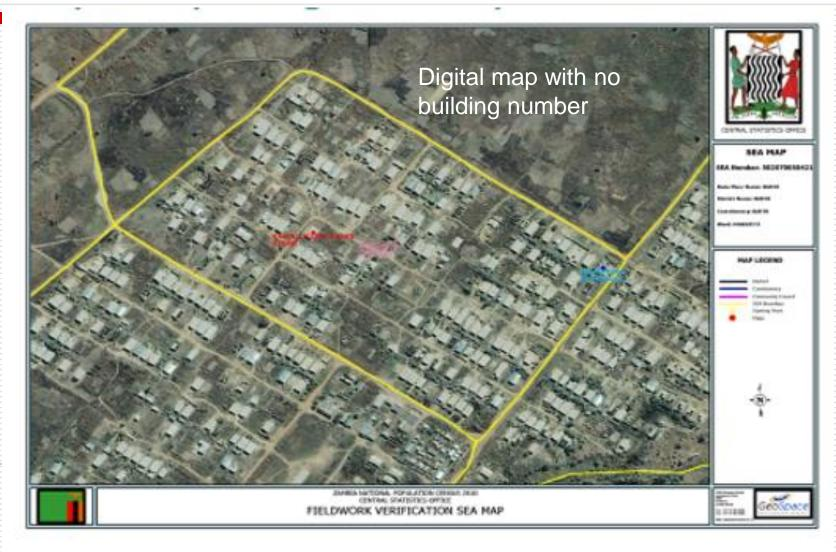
Generating Enumeration Areas: Operational geographic unit





United Nations Statistics Division

Census maps with Geospatial Information





United Nations Statistics Division

Census maps with Geospatial Information





Integration with GPS

GPS data on EA boundary Building location Other relevant features (Road, service facilities)

Integrating with census data

• Types of building (residential,

government offices, schools, malls, etc.)

- Building/Housing unit characteristics
- Demographic, social and economic characteristics of population

Opportunity for 2020 round with the use of handheld devices for data collection in the field enumeration



Main Benefits of Using Geospatial Information

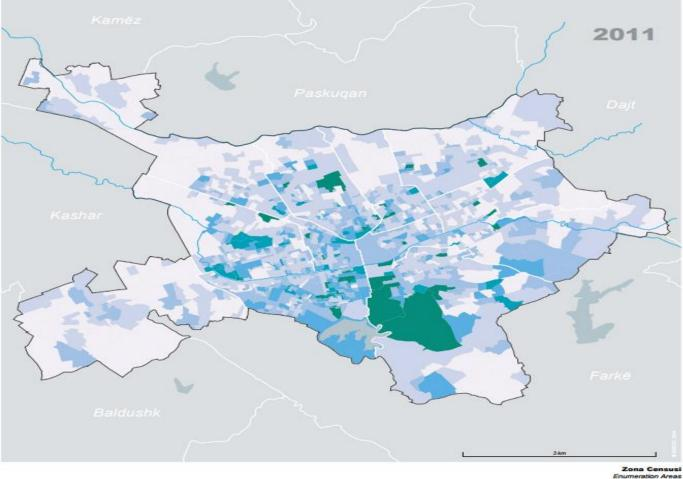
Enumeration

- Coverage of population improved significantly
- Efficient monitoring-integration of management information system with GIS
- Use of GPS opportunity for real time monitoring at central and local level
- Less time for field work
- Dissemination of Geospatially enabled statistic
 - Thematic mapping of census data-static/dynamic
 - More understandable and meaningful data for policy analysis and monitoring SDG indicators
 - Flexibility in data dissemination by different geographical areas- such as EA and grid approach

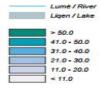


Banesat e pazëna në Tiranë

Unoccupied dwellings in Tirana

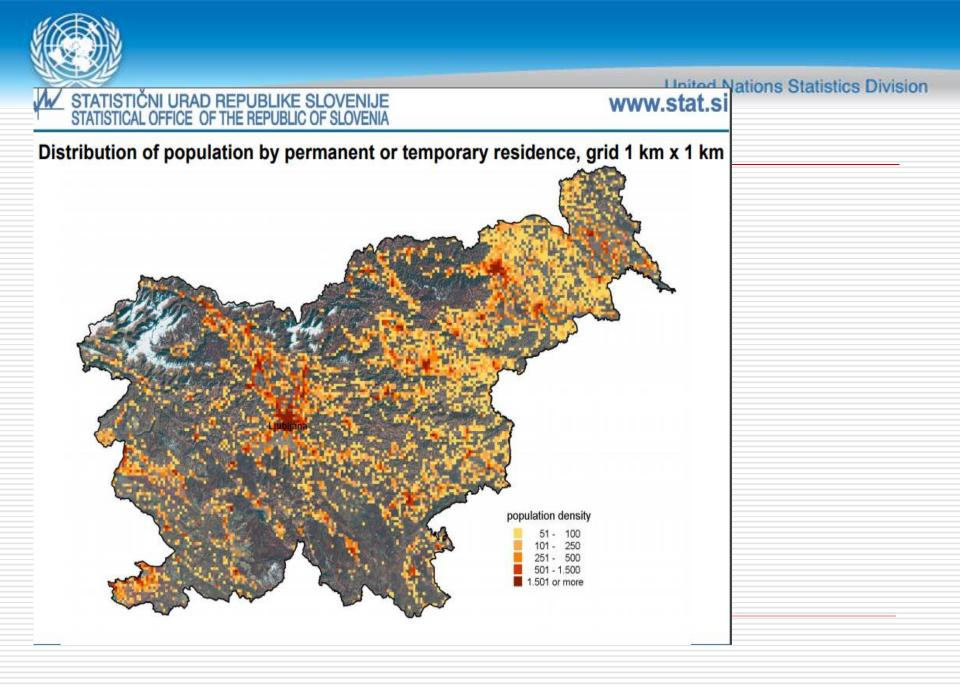


s Statistics Division



Raporti i numrit të banesave të pazëna ndaj numrit të banesave gjithsej, në %. Banesat e pazëna pëfshijnë banesat boshe dhe ato për qëllime dytësore ose sezonale.

Ratio of the number of unoccupied dwellings to the total number of housing units, in %. Unoccupied housing units include dwellings reserved for seasonal or secondary use and vacant dwellings.





Main challenges and opportunities

Updating digital maps in the inter-censal period

- Changes in administrative boundaries
- Adding new buildings
- Other necessary information

NSOs usually don't have a resource and capacity....

- Lack of capacity in NSOs for undertaking geospatial analysis
- Standardization of national address system
- Difficulties in data integration and comparability overtime



Main challenges and opportunities

- Improving Geospatial Information and Integrating with statistical information- how to benefit from the use of electronic data collection technologies
- Strong collaboration between geospatial information agency and NSOs for producing and disseminating census maps
- Sustainable system for updating and sharing geospatial information

• Qatar Nationwide GIS-The GISnet

tar Nationwide GIS setup (of more than 90 Govt./Semi-Govt. Agencies) makes the use of GIS Qatar Statistics and its integration special and different from other NSOs. Ministry of Municipality and Environment

